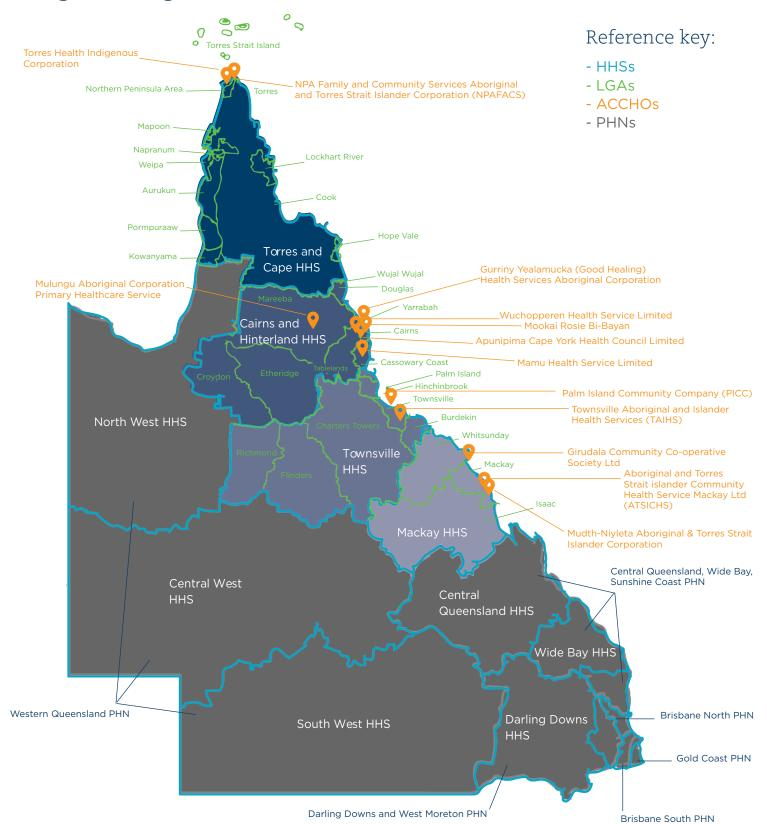
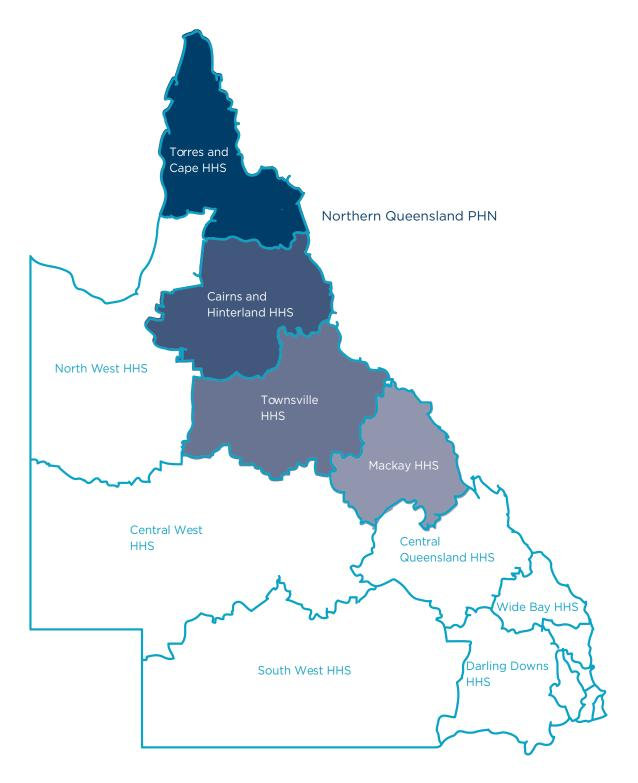


NQPHN region with Queensland HHSs, LGAs, ACCHOs, and neighbouring PHNs



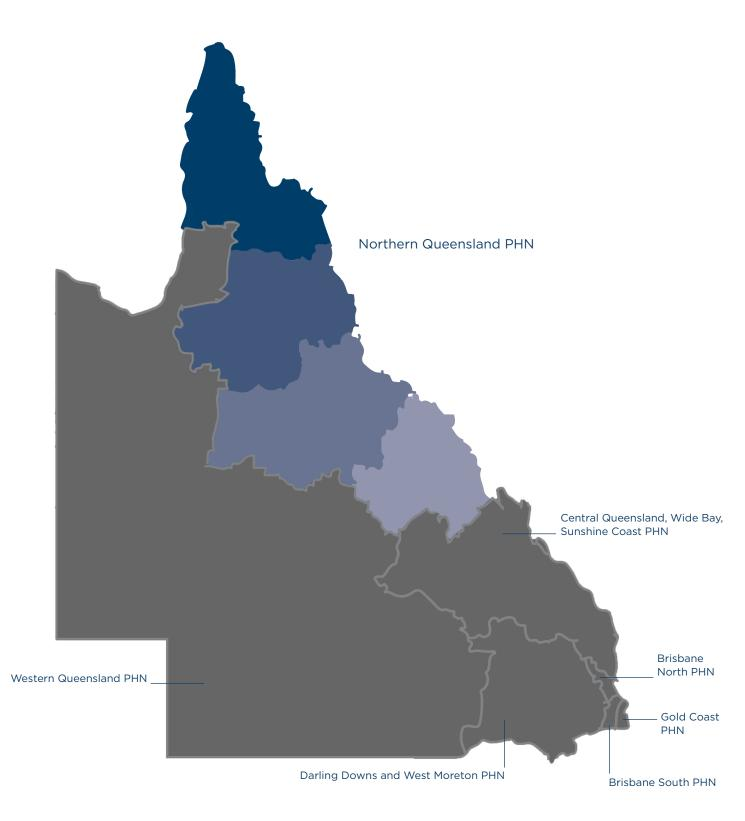


NQPHN region with Queensland Hospital and Health Services (HHSs)





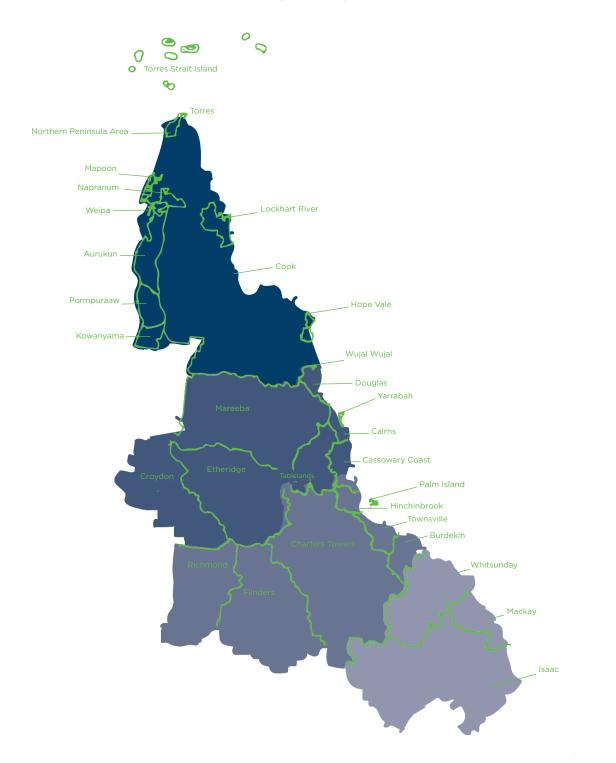
NQPHN region with neighboring Primary Health Networks (PHNs)



Source: https://www.health.gov.au/resources/publications/queensland-primary-health-networks-phn-boundary-maps (2018)

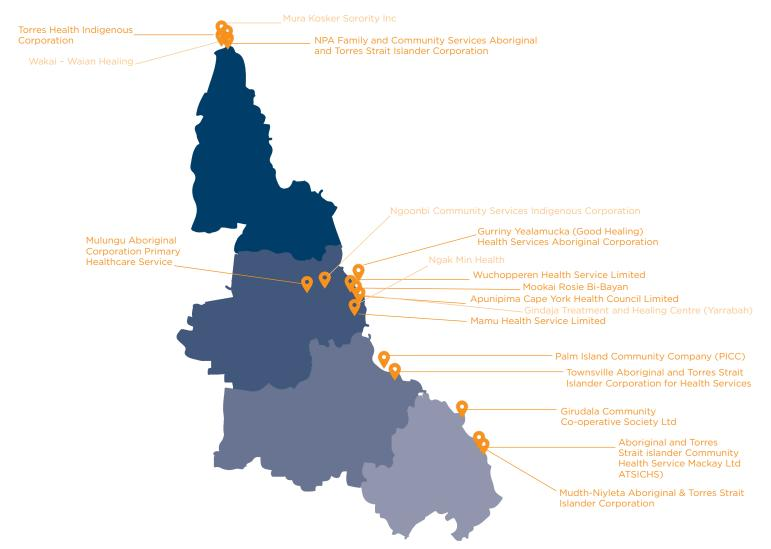


NQPHN region with Local Government Areas (LGAs)



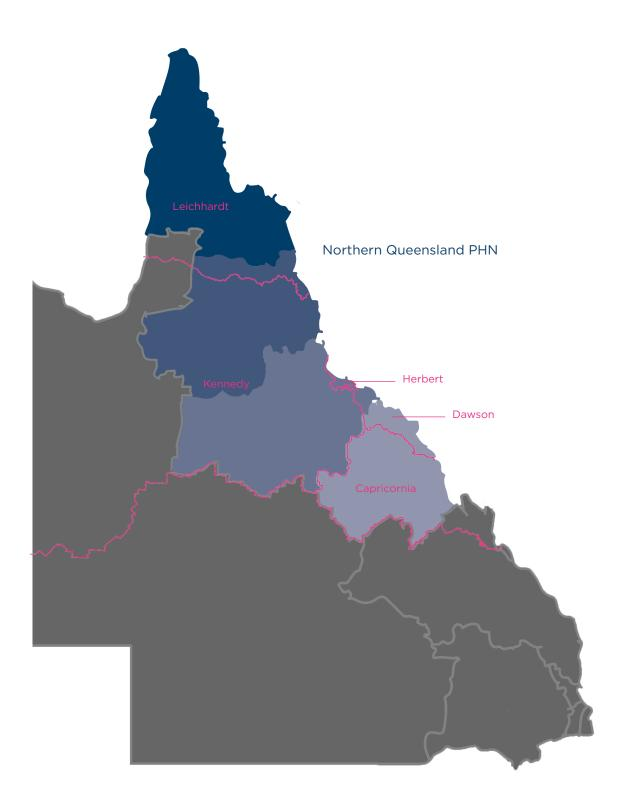


NQPHN region with Aboriginal Community Controlled Health Organisations (ACCHOs) and Aboriginal Medical Services (AMSs)





NQPHN region with federal electorate boundaries





NQPHN region with state electorate boundaries

